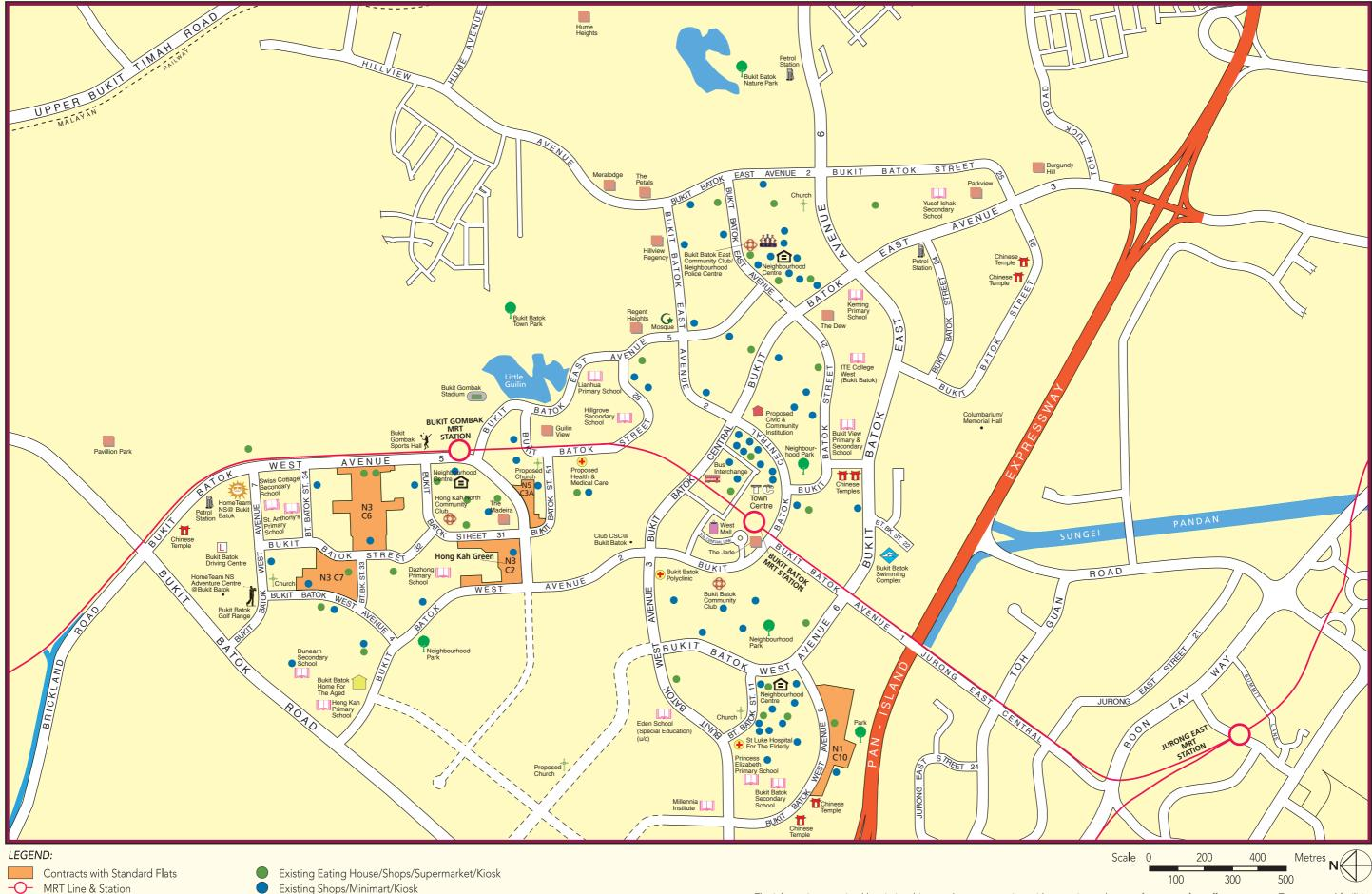
BUKIT BATOK Town Map

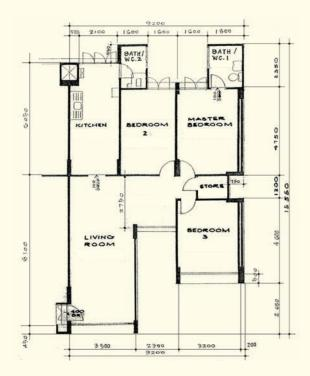


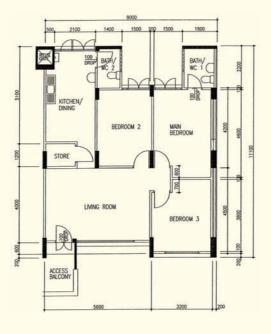
- Existing Shops/Minimart/Kiosk

==== Proposed Road/Under Construction

Notes: All proposed developments are subject to change and planning approval. Proposed Civic & Community Institution includes examples like Association, Home for the Aged, Community Centre/Club, Library, etc., subject to change and planning approval. Proposed Health & Medical Care (eg. Nursing Home) subject to change and planning approval.

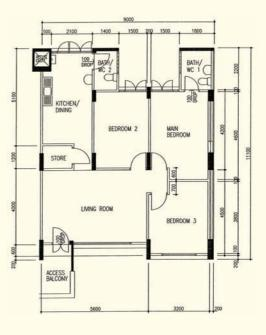
The information contained herein is subject to change at any time without notice and cannot form part of an offer or contract. The proposed facilities and their locations as shown are only estimates. The proposed facilities may include other ancillary uses allowed under URA's prevailing Development Control guidelines. For example, places of worship may also include columbarium as an ancillary use, while community centres may also include childcare centres. The implementation of the facilities is subject to review by the Government or competent authorities. While reasonable care has been taken in providing this information, HDB shall not be responsible in any way for any damage or loss suffered by any person whether directly or indirectly as a result of reliance on the said information or as a result of any error or omission therein.



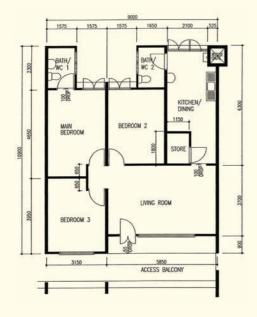




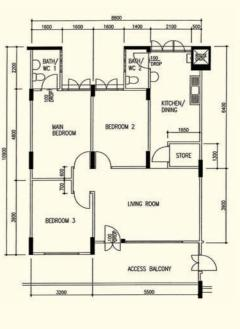
4 - Room Hong Kah Green BB N3 C2 Block 306, #03-121**



4 - Room BB N3 C7 Block 328, #03-81**







4 - Room BB N5 C3A Block 532, #08-146**

**This is a Repurchased Flat Photographs and the revised floor plan (if any) can be viewed at www.hdb.gov.sg/esales

**This is a Repurchased Flat Photographs and the revised floor plan (if any) can be viewed at www.hdb.gov.sg/esales